REGION 1 Northwestern New Mexico

NEW DEAL ART AND STRUCTURES

Schools and Public Buildings from the New Deal Era, some of which, house New Deal art

Use the following identifiers when you go sleuthing through New Mexico to find the buildings and structures built by the New Deal (ND); find the ones that also have ND public art in them (ND/Art), find the ones that have furniture and fixtures gracing them (ND/Furniture & fixtures); and finally the public buildings that were not built by the New Deal but have the fortune of displaying the ND art in them. (ART ONLY).

McKinley County GALLUP

McKinley County Courthouse - ND/Art Octavia Fellin Public Library - Art Only Comcast TV Office - ND (Formerly The Yellow Post Office) Some School Bldgs: High School Library - Art Only (7) Elementary School - Art Only

L.B. Mitchell Recreation Center - ND (Formerly National Guard Armory) Waterworks Sewer System Hospital

Rio Arriba Countv

15 Rural Schools

EL RITO Northern New Mexico College - ND/Art/ Furniture

ESPAÑOLA

City Hall - ND Jr. High School Bldgs - ND Fire Station - ND Bond House Museum - Art Only

Sandoval County BERNALILLO

Coronado State Monument - ND/Art Roosevelt Elem. School - ND

JEMEZ SPRINGS Fish Hatchery - ND Jemez Spanish Mission Ruins Stabilization - ND School - ND

San Juan County

AZTEC Aztec Museum - ND (Downtown was City Hall) Aztec Ruins National Monument - ND/Art School - ND

FARMINGTON

Children's Museum - ND (Formerly Library and the SW Room) Junior High School - ND Chaco Canyon Museum - ND School - ND

KIRTLAND

Outhouses - 800 Were scheduled to be built in San Juan county, typical of such production statewide. May still have some standing and same in other rural areas of the state School - ND

NORTHWESTERN CCC CAMPS

Civilian Conservation Corps

Rio Arriba County

SCS-3-N Abiquiu Coyote El Rito F-56-N F-34; F-1-N; F-35-N; SCS-4-N; F-5 F-37-N; F-36; SCS-5-N; NM-2-W Española F-13-N; F-41-N F-3-N; F-55-N; F-5 La Madera Vallecitos Velarde SCS-5-N

McKinley

NP-2 Chaco Canyon

Sandoval County F-22; F-31 Jemez Springs Ojo del Espiritu Santo Grant Paliza Canyon Pena Blanca F-32-N; F-33 F-30-N; F-31 SCS-7-N; SCS-8-N Policia Canyon San Ysidro Tent Rocks

San Juan County

Bloomfield G-101-N Chaco Culture National Historic Park NP-2-N

The letters in the numbering system of the camps stand for the following: F - Forest Service; SCS - Soil Conservation Services; G - Grazing Service; PE - Private: Land Erosion; NP - National Park Service; SP - State Parks

PARKS/MONUMENTS

941

Statewide

McKinley County Bluewater Lake State Park (575) 876-2391

BLANCO

School - ND

Rio Arriba County El Vado State Park (575) 588-7247

Sandoval County Coronado State Mo 1-800-419-3738

Jemez State Monument 1-800-426-7850

San Juan County Aztec Ruins National Monument (575) 334-6174

Chaco Culture Nat. Historical Park (575) 786-7014

Las Vegas

Bandelie

NEW DEAL ART AND STRUCTURES Schools and Public Buildings from the New Deal Era, some of which house New Deal art.

Use the following identifiers when you go sleuthing through New Mexico to find the buildings and structures built by the New Deal (ND); find the ones that also have ND public art in them (ND/Art), find the ones that have furniture and fixtures gracing them (ND/ Furniture & fixtures); and finally the public buildings that were not built by the New Deal but have the fortune of displaying the ND art in them. (ART ONLY).

LAS VEGAS

Rough Riders Museum - ND NM Highlands Univ. - ND

Lincoln Park/Gazebo

Fish Hatchery - ND

Santa Fe County

Supreme Court - ND/Art

Highway Dept. - ND

Boys Club - ND

Agua Fria - ND

Carlos Gilbert - ND

Capshaw - Art Only

Schools:

Hospital

Asylum

School - ND

EDGEWOOD

Ball Park - ND

Rock Walls - ND

School - ND

SANTA FE

MADRID

PECOS

Colfax County BERNAL

CIMARRON Town Hall - Furniture

School - ND

School - ND

School - ND

MT. VALLEY School - ND

NEWTON


RATON


Arthur Johnson Memorial Library - ND/Art Schools: ND Kearney Elem Raton High School Longfellow Elem. Ration Middle School - ND/Art Columbine Flem Colfax County Courthouse - ND Nat. Guard Ármory - ND Shuler Theater - Art Only El Portal Hotel - Art Only City Hall - Art Only The Ditch-water diversion project - ND


Bandelier National Monument - ND/Art Bandelier Fire Lookout Tower - ND

are continued on the reverse side of this map

View a list of the CCC Camps and Parks/Monuments for Northeastern New Mexico on the reverse side.







Northeastern New Mexico



FARLEY School - ND MAXWELL City Hall - ND


MIAMI

School - ND

Los Alamos County

Mora County Courthouse & Jail - ND High School - Gym, Auditorium - ND Schools - ND Guadalupita Holman Oñate

New Deal Art & Structures of Northeastern New Mexico



BANDELIER **Mora County** MORA

WAGON MOUND

Community Bldg - ND City Hall - ND School - ND/Art, Furniture Waterworks



San Miguel County Conchas Dam And Recreational Area - ND/Art

Las Vegas School - ND/Art, plus 11 other rural schools San Miguel County Courthouse & Jail - ND West Community Center - ND Kings Stadium - ND

Camp Luna Improvements - ND State Mental Hospital Improvements - ND Rehabilitation Hospital, (Formerly St. Anthony's) - ND

Rogers Hall - ND/Art Ilfeld Auditorium Lobby - Art Only

Pecos Mission Improvements - ND

La Cueva Road (Co. Hwy 63A) goes to Forest Lookout Tower - ND

Old School - Now Smiths Grocery - ND

Public Library - ND/Art (Formerly City Hall and Fire Station) Santa Fe County Courthouse & Jail - ND. National Park Service Building - ND/Art School For Deaf: 1050 Cerrillos - ND/Art

Villagra Building - ND State Capitol And Annex - Art Only Laboratory Of Anthropology - Art, Archival

Papers, Landscaping State Archives Of NM - ND Archival Records Museum of Fine Arts - Art Only Museum of Indian Arts and Culture-Art Only Museum of International Folk Art - Art Only Chavez History Library - Art and Archival Papers Federal Courthouse - Art Only NM Taxation And Revenue Dept. - Art Only NM Human Services Dept. - Art Only State Library - Art And Archival Papers

Former State Police Hdqtrs - ND

Part Of Wood Gormley - ND Harvey Jr. High Bldg. - ND

Cerrillos - ND Chimayo - ND Galisteo - ND Golden - Art Only


River Park along Alameda & Rock Embankments - ND

Clayton



NATIONAL NEW DEAL PRESERVATION P. O. BOX 602 SANTA FE, NM 87504-0602

ASSOCIATION



Westwind - Pueblo Maiden by Joseph Fleck Octavia Fellin Library, Gallup

REGIONS 1&2 NORTHWESTERN AND NORTHEASTERN NEW MEXICO

Funding for this project was provided by New Mexico Humanities Council

and New Mexico Chapter of the National New Deal Preservation Association

The New Deal Legacy IN NEW MEXICO

This map identifies to you the vast accomplishments of the various New Deal programs and projects that took place in New Mexico between 1933-43. This was considered the Great Depression or Dust Bowl Era in our nation and its accomplishments are too frequently unknown or taken for granted. The map focuses on those accomplishments - public buildings (post offices, courthouses, libraries, schools, etc.; public art in those buildings (murals, paintings, sculptures); parks and monuments (state, national and even local) and we also included most of the 120 CCC camps as a means of alerting you to the fact that much conservation of lands and forests, creation of roads, trails and dams would be found near those camps. Most of the camps are now gone or where some structures still exist, they are being used for another purpose. The same may be true about the hundreds of schools that served rural areas and in small towns. Many are still serving their original purpose while others may now be senior or community centers or even homes

What was the New Deal? Some may not know while our elders remember well how the different federally funded programs rose out of the efforts of President Franklin Roosevelt's administration to solve the economic and social destitution this country was facing. It was made up of a variety of work programs with different names that could employ laborers (both skilled and unskilled), professionally trained folks and talented artists, musicians and writers. By 1935 over half of the state's population of approximately 425,000 had a job with either the WPA, Civil Works Administration, Public Works Administration, Civilian Conservation Corps (CCC), National Youth Administration and the Rural Electric Administration had been created to bring electricity to our rural areas. The Farm Security Administration hired photographers to record what we looked like at the time and what was getting done. Not shown on the map are all the new Social Security Administration program offices that were set up to start providing monthly financial aid to disabled and elderly and all the banks that have your funds protected thanks to the New Deal's Federal Deposit Insurance Commission (FDIC).

In the northeastern and east central areas of the state there was 72.8% of the populace involved with these work opportunities. This was the heavy Dust Bowl area of our state where the soil like in other states was not fit to farm and families had to be moved out to new Resettlement Areas across the state and nation The federal government worked with state, county and local entities to match workers with the needs of the governmental bodies responsible for serving the public. Our then Governor Clyde Tingley worked closely with FDR to get as much as possible for his state. Consequently this partnership gave everyone HOPE.

In 2008-2009 our nation and state celebrated the 75th anniversary of Roosevelt's New Deal. Hopefully this updated map will give you a guide to go and see for yourself how and why the New Deal is still a "Good Deal" today and there is still a Great Deal of it across this Land of Enchantment.

We hope you enjoy seeing some New Mexico treasures that you may have missed before.



Funding for this project was provided by The New Mexico Humanities Council and New Mexico Chapter of the National New Deal Preservation Association

(505) 473-3985 • newdeal@cybermesa.com

THE NEW DEAL IN NEW MEXICO



Clayton craftsman were not limited in items they made for the town's chools. Many are still in use in the schools today and also in their WPA Museum.



"Winter Mass" by Gene Kloss is one of the nine etchings that she made for the Federal Art Project and they were reproduced and distributed to many schools and institutions all over the state. Some are still in place like at the National Park Service's Old Santa Fe Train Building in Santa Fe while others have disappeared. Help us find the missing ones.

REGION 1 NORTHWESTERN NEW MEXICO



NEW DEAL ART AND STRUCTURES Continued from reverse side

ROY

Santa Fe County (cont.) STANLEY - Old School - ND

Taos County

TAOS

Old Courthouse: North Side Of Taos Plaza - ND/Art Old High School: Now Part Of Middle School - ND Taos Valley School On Randall St - ND Fire Station - ND/Art Mostly Not ND Fish Hatchery - ND Harwood Museum Improvements - ND/Art, Furniture Old Post Office - ND

Schools - ND Amalia Costilla Ranchos de Taos Arrovo Hondo El Prado Rodarte

110701101100	LIIIGGO	Rodano	
rroyo Seco	Llano	San Crsitoba	
anone	Quemado	Skarda	
erro	Pilar	Talpa	
hamisal	Questa	·	
aos High School - Art only aos School Admin. Office - Art only			

Harding County

6 Schools - ND Buevros Roy Rosebud Mills MOSQUERO Waterworks

Waterworks Kiowa National Grasslands

Union County 14 Schools - ND Kiowa National Grasslands

AMISTAD - School Gym

FOLSOM - School - ND

HAYDEN School Bldg, Rock Wall - ND

KENTON Goodson School and Rock Wall - ND

CLAYTON High School, Junior High - ND/Art and WPA Museum Old Munroe Library - ND City Hall - ND City Park - ND

SOFIA - School - ND

SPRINGER

Boy's Reform School-Some Bldgs - ND Forrester Grade School - ND Old Miranda Gym - ND Football Field And Rock Wall - ND Springer Public Library - ND/Art Waterworks

NORTHEASTERN CCC CAMPS Civilian Conservation Corps

Los Alamos	6 County	Santa Fe C	0
Bandelier	NM-1-N;	Glorieta	F
	NP-3-N; NP-4-N	Coyote	F
Dtowi		Santa Fe	F
Mora Count	tv		P
	3		Ŭ
a Cueva	F-6; SCS-28-N	Santa Fe Hyde State Park	S
San Miguel	County		
san miguci	County	Tesuque	F
Conchas Dam State Park	SP-8-N	Taos Count	ty
		Peñasco	F
Rio Gallinas	F-21-N		
Romeroville	F-20-N	Tres Piedras	F
as Vegas	F-6	Tres Ritos	F
-		Vadito	

The letters in the numbering system of the camps stand for the following: F - Forest Service; SCS - Soil Conservation Services; G - Grazing Service; PE - Private: Land Erosion; NP - National Park Service; SP - State Parks

PARKS/MONUMENTS

ounty F-53-N; F-56; F-13; F-5

F-56; F-29 -28-N; NP-4; F-23 PE-201-N; SP-1; F-53 SCS-17-N; F-55; DRS-1

SP-1-N; SP-4-N F-23-N

-31-N -4-N -6-N

Harding/Union Counties Kiowa National Grasslands

Los Alamos County

Bandelier National Monument (575) 672-0343

San Miguel County

Conchas Dam/Recreational Area (575) 868-2270

Pecos National Historical Park (505) 757-6414

Santa Fe County

Hyde Memorial State Park (505) 983-7175

Ft. Marcy Park Santa Fe River Park

